SUNNY SLOPE U.S. CHICKEN COLONY

SUBDIVISION OF FORTY ACRES IN SE14SE14 OF SECTION 3 TOWNSHIP 2 I RANGE HOWELL COUNTY MISSOURI

Examining The Record

A Sensible Approach To 21st Century Office Research

	20									4 °				20	1						
N					LAKI	EYEL	DER	5) i i i i							· S 7	Γ,
	6	50	"		"	1	""	1	"	"	1	"	30	3	0	"	"	"	"	/ "	11
	013	12	.//	10	9	8	76	6	5	4	3	2	1	1.	8	//	10	9.	8	1	5
evelopers,					15-190										*	y n					
ereby de- N	10				Age to being	יםטס	Cods C.C. all	35	120								i Ath			ST	<i>r</i>
follows: Ra	y L.	Ri	ggs		PL	5-	S	ur	vej	V	ice	Pi	es	ide	211	t-]	Mis	50	ur.	Ī	
hree(3)	314	F	of	aba	din	AA C	Pec	ŝį	ât.	ia1	Só	Par	tío.	115,	3 L	Ł	75	16	17	18	19
laires has	1		F	Ves	t I	Plai	ins	, <i>M</i>	10	-1	Vic	ev	i11e	1	Z						
				1	12,44	.16	1/2	国际	3-44.9												4
venues	215	12	11	10	9	8	1	6	5	4	3	2	1	1	г,	11	10	9.	8	1	6
v Joes						fgs	7-53 L		ey	OF.	S.C						, and			477	
seforever. N				3/8	E I NOT I	VORC	AS				7										and the same
	1		· v									1 / A 1 / A								.s	
s,dlor-							1						1			2 1.2 37			· · · · · · · · · · · · · · · · · · ·		1-0
ese presents	19/	16	11		10	10	20	11	22	23	1.4	20	01	3				11	11,250	10	10

Introduction of Topics

- Definitions and Type of Survey
- Deed Research
- GLO Research
- Subsequent Survey Research
- Uncommon Record Sources
- Subdivision Research
- Geodetic and Topographic Surveys
- ALTA/NSPS Land Title Surveys
- Maps
- Professional Rapport
- Survey Indexing

Definitions

2 CSR 90-60.030 General Land Surveying Requirements

(1) Records Research

- (A) Every survey executed shall be based on the property description of the parcel or parent tract taken from the public records; and
- (B) Prior to performing the fieldwork, the professional land surveyor shall acquire sufficient data to ascertain the record title boundary of the parcel(s) to be surveyed (such as: adjoining deeds, maps, right-of-way plans, subdivision plats, original plats and notes, and subsequent surveys). This requirement does not obligate the professional land surveyor to search the entire chain of title.

Black's Law Dictionary

Record – "A documentary account of past events, usually designed to memorialize those events; information that is inscribed on a tangible medium or that, having been stored in an electronic or other medium, is retrievable in perceivable form."


Dictionary.com

Research – "Diligent and systematic inquiry or investigation into a subject in order to discover or revise facts..."

Websters 1828 - "Diligent inquiry or examination in seeking facts or principles... To search or examine with continued care."

Deed Research

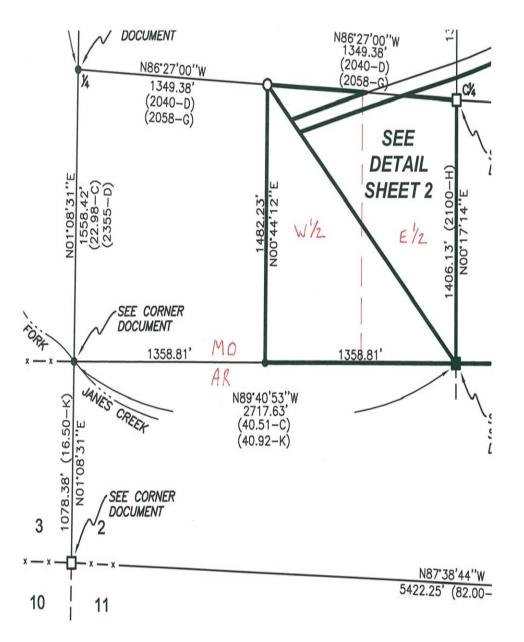
- Assessor's Office
 - GIS Map Online
- Recorder's Office
 - Deed Search Online
- Abstract or Land Title Office
- GLO Land Patents (Later)
- Abstract of Title (rare and becoming rarer!)
- Direct/Inverted (Grantee/Grantor) Index



		INVERTED ABSTRACT				AND INDEX TO DEEDS	
No.	CRANTE		Date of Instrument Date of Filling Instrument Month Day Year Month Day Year Hour Min amam.	Nature of Instrument	RECORDED Book Page	PARTS OF SECTIONS, TOWNS AND ADDITIONS	Sec. Two. Eng. Acres 100min
	usehwonder Gerry X + Wife	R. H. Aminett are Oax Rewitt	Nor 16 1979 Jan 3 1980 9 05a	W	Ost. 4 2880 See Reco		
229-80 M	pie, Francisce l.	Thomas James Lewis + Wife	Dec 19 1979 Jan 18 1980 1-00 p	W	" 229-80 PE NW1/4	A A 11.11 1 1 1 1 1 1 1 1 1 1 1 1 1 1 1	ac a7 8

ano)	Rever S. I raife	Zitter, Edwood G. raije Oct.	21 19/0 1	11 1000 1904	W	400	104	and discount of	15	23	10	100
ATH	10:1 , x. y. ruge stal	The late of the	11 (165 7100.	16 188 11 45 m	4			SE14 + E12 of SW14	12	26	8	241
	Richards, Murght Fruite	Ha Frevers, litardes of ruite Oct.	18 1968 Alec.	2 1868 3 200	W	377	290	Rate 213 in Block I of Thestonet as AU to all the				110
2909	Ruby, John H. ruite	State of Mo. Highway beomin Oct.	22 1968 Nec	2 1968 4 150	Enement.	377	293	Swiecord				
29/5	Rickman, Jim , wife	Ramos, Rul + Ingacio Roque Nov.	22 19/0 1/00	2 1010 10 11				0 42 (00 1	19	24	2	4
	1011 100				1./	440	011	Tet 3 in Black of Hoodland, Height Subs. of the of hat 2 of Walter TH. of Rat 2 of NoW14 Whole Kat 8 of Honors Nobel of Antione book of the	19	24 2	3	
		Honnycuck, R.J. +wife Mor.	26 1968 Hec.	18 1168 4 00m	W	379	97		12	27	7	46
2001 21/A	10 4 Deamon 4. + Wife	Hensley, blonald Rrwife Dec.	23 1968 Alec. 5	23 1968 3400	W	379	111	W/2 of NW14 of NE/4; SE/4 of NE/4 + N/2 of SW/4 of NE/4	13	24 1	7	
3110	noverto, Chyfard Ynuife	Stilwell, Charles A. ruige Dec.	19 1968 Dec	30 1968 9000		379	121	Rat 8 in Black 5 of Hickory Hills Estates of pt. of Niz of Bats 1+20114	19	27 9	9	
	00 1 0	Je las						Som macks of Hillmary Hills Edites of the govern yours 1+ 29 in	14			
		-10/0-										
44	Range, Frank R. wife	=1969=	. 0	100	1,1	du-						
66	Pilloll Oll 1:	Allison, James LeRoy vurife stat Hec.	17 1968 Jan.	6 1969 3 509	1.1	379	70	N'2 of Rat 2 of SW14 + W/2 of N'12 of Rat 1 of SW14	18	27	9 .	52.17
400	THE THE PARTY OF T		The state of the s		- //							

Also, the Southeast Quarter (SE $\frac{1}{4}$) of the Northwest Quarter (NW $\frac{1}{4}$); and the East Half (E $\frac{1}{2}$) of the Northeast Quarter (NE $\frac{1}{4}$) of the Southwest Fractional Quarter (SW Frl. $\frac{1}{4}$) of Section Two (2), Township Twenty-one (21), Range Four (4), which lies North of the State line.



All of Block 1 of E. of Lot 1 of NE. of Section 2, township 21 Range 4. West. 4.97 acres. Block 2 in E. SE. frl. of Section 2 township 21 Range 4. 4.92 acres. Block 2 of W. of lot 1 of NE. of Section 2 township 21 Range 4-11.50 acres. Blocks 3 and 4 in W. of SE frl. of Section 2 township 21 Range 4.

Block 3, -(6.15 acres and Block 4, contains 25.50 acres)

All being in J. C. Taylor and Harriet Taylor's subdivision of said land, shown shown in Plat Book 2 page 3, and Plat Book 4 page 39, Oregon County, Missouri.

Also SE. NW. of and E. of NE of SW. frl. of Section 2 Township 21 Range 4 nor th of State line. containly in the aggregate 104 acres of land more or less.

except public roads and easement for power line.

All of Southwest quarter (SW_4^1) Northwest quarter (NW_4^1) and Northwest quarter (NW_4^1) Southwest quarter (SW_4^1) and West one half (W_7^1) ; Northeast quarter (NW_4^1) Southwest quarter (SW_4^1) of Section 2, Township Twenty-one (21); Range Four (4) West, containing 104 acres of land more or less.

W. 2 NE. 3 SW. 2 being same as Block 2 in Arnolds subdivision said W. 2 NE. 4 SW. 4.

Spicial	93 (65
620 AWARRANTY DEED-With Statutery Acknowledgments,	GEO, D. ELANAND & CO., ET. LOVIE.
This Fine Hill with the Bank day of Shifty and face on the Bank and day of Shifty and face of the Charles of Anna Language Charles of Charles of Anna Language Charles of Ch	D. Go Thousand Nino Hundred
of The Country of Oregon and the Sawif Mesoure	part
of the Country of Oragon the State of African State of	
WITNESSEZH, That the said part of the first part, in consideration of the sum of to the sum of the sum of the second part, the receipt of which is hereby acknowledged,	DOLLARS,
Bargain and Sell, Convey and Confirm unto the said partof the second part,heirs and	assigns, the following described
The South East one fourth of the North west que	arter and The
West quarted (North of the States in) Blocked One (3) land Fair (4) of f. C. Taylor's Subdivision of the	(1) Two (2) Thru East Half of Lot (1)
South East quarter and the north each one of	ourth of the south

Type of Survey Determines:

- 1. The Type of Research
- 2. The Extent of the Research

Types of Surveys

- Rural Boundary Survey
- Urban Large Tract Survey
- Subdivision Lot Survey
- Topographic Survey
- Geodetic Survey
- ALTA/NSPS Land Title Survey
- Etc.!!!

Rural Boundary Surveys, U.S. Forest Service Surveys, U.S. FWS Surveys, Missouri Conservation Dept. Surveys, Etc.

- GLO Record
- Subsequent Survey Record
- MODoT Information
- USFS "Yellow Sheets"
- Other Record Sources

Record Information Chronicled in an Orderly Fashion

Corner Search Sheets

Bound Corner Fieldbooks

Electronic Medium

GLO Record

- Missouri Land Survey Program
 - Field Notes
 - GLO Plats
- BLM-GLO Website
 - GLO Plats
 - GLO Patents
 - GLO Field Notes
- County GLO Book(s)
- County GLO Plat Book(s)

Subsequent Survey Record

- Missouri Land Survey Program
 - County Surveyors Record
 - Private Surveyors Records
 - Private Survey Collections
 - Railroad Maps

Some Notable Exceptions


- Private Survey Records
 - Un-recorded
 - Your own and fellow surveyors
- Un-Indexed County Records
- Public/Private Records traced by local knowledge or peculiar tradition
 - Heiskell's Witness
 - Clark's Corner Witness Books


MODoT Records

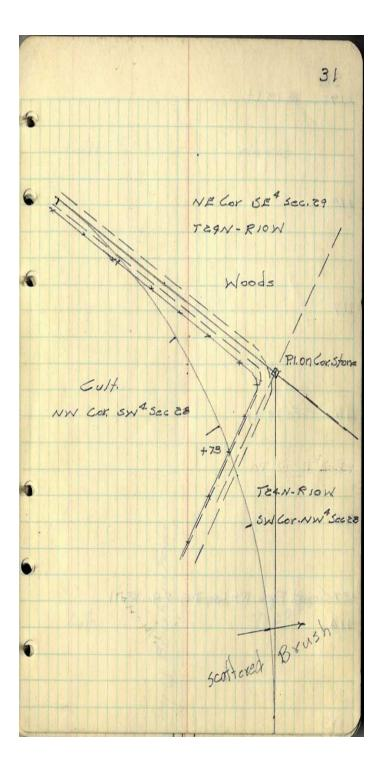
- Route Plans
- Fieldbook Land Ties

USFS Records

"Yellow Sheets"







U. S. Department of Agriculture FOREST SERVICE

..... NATIONAL FOREST

COF	NEF	RS O	F THE	PUBL	IC S	SURV	EY
T. 2	3	R	10				Mer.
15-10	8 21	-26-1		Corner	-		
1-95-1	112	2/	4	and	Market Control		
/	aky ziwa		-4	4.0	1128		
			SHOW	mes:			n place
Dimens	ions a	bove gr	round	r notches, o			inches
CAR	DINAL	POSITI	ON	DIA	GONAL	POSIT	ION
1900							
N	W	S	E	NW	sw	SE	NE .
Mound	of			is locate	i		
	Pits	are lo	eated				
Sket	teh mari blanks	kings of I below, gi	Bearing Tr	ees (or Rock ngs from C	s) in prop orner to	per box a	ind ind
Dist	innees in	Links.			1		
	- age			-			
				1	14		
Species	XVI	y and	Ker.	W			****
Diamete	er	7	4/3/1				***
Bearing		L	ZV:WA				
Distanc			30				
				nuine La	nd Offic	ce Corr	ner?
If not,	why?.				45.4		

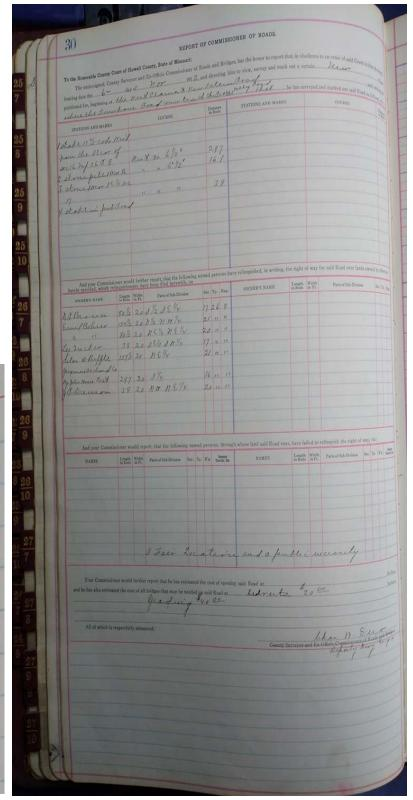
1							
			2 3	1. 14		. 4	/
and the same	, 4,		2016	(Signatur	(e)	The said	
5/13	73	3/	de	12/7	5 2	21/19	1
1/	(Date)	1 4	8	7304	(Title)		

T. 25 R. /0	Mer.
(Make sketch of topography near Corner)	
10 -10 -10	
Sec. Sec.	8/
Sent Sent	
A 4	-
10 6	7.5
Sec. Sec.	
The state of the s	
Metal Location Poster is on a	
elder last of comes	
from which this Corner bears 2	2
Give any further facts which will aid in findi	ng this
Corner again.	
Corner. S. Ch. M. N. fr	he
	munit.
	mining/
100000000000000000000000000000000000000	*

Uncommon Record Sources

- County Clerk Records
 - County Road Deeds
 - County Road Surveys
- County Deed Books

petitioned tor, beginning	au Maganian de la constante de	Distance in Rods
STATIONS AND MARKS	COURSE	
STATIONS ALL WIS	X	
1 stake 17 7/5 rode Wes	11/0	297
from the SEcor of	Mrs X va 6/2°	161
2 stone pele 1 reor 16	(0 /1)	
3. stone proor DE/x P	11	38
17	(()	
4. stake in pub do	d	
1		

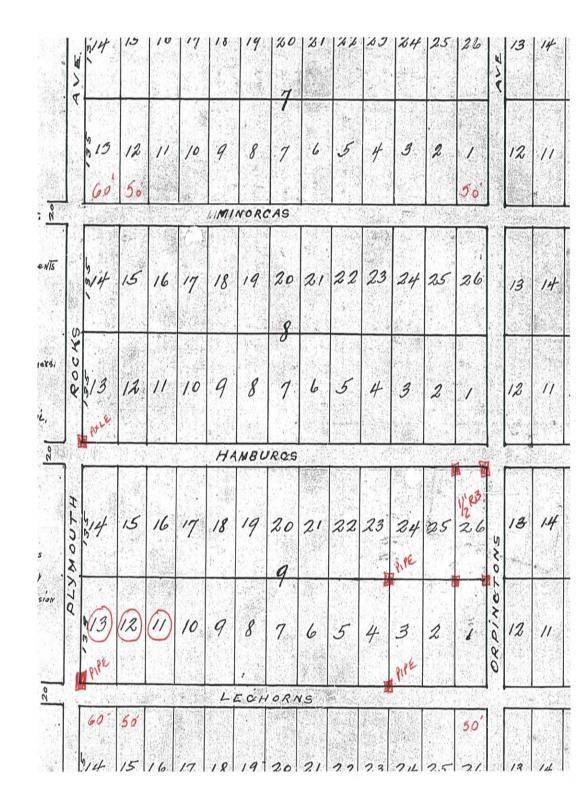


The End Result

1817	610 50	RVEY 1	10L 298	P. 211			2003 EUND			"yP	FIRM	iy bk	Tis	1.	3 €	OF	
70.1	POST						RR 7/8										10
	8"90	NTIE	2781	183.5			WT's	- I Have									
		NZHW							WIT	A	cc						
		,				6	PIPE 5 END G	ATE	N	70	K/ E	8	111	CON	()		
		*				6	PIPE &	tc	N8	ow!		3,4	111	COM	()		
			a la				1' P6		583	°x/	2	4.9'	_				
5/14/75	HCPB-	F/43 LS	1353 H	VEFMAN											-		
	"SE COL	3 SEC 31	TZ3NR8	W STON	E "												
	1	+ ON PLAT	700	17	9					Î				-			
1883	HC SRI	8-A/119	C.S. [SROWN						T				-			
	"CORNER.	AT EBY	INTERSECT	ION. NO	-												
	WITHES.	S TREES S	TANDING"							4					-		
	F5	20"X7")	24"						_	P				-		-	
		TIMBER M								×				+	4	-	-
1905	HC SR	B-C/416	C.S. E	NO				-	+/						+	-	
		NER STON				~ X.	-0-	-	-6	H	7		STON			+	-
1920	HUSRI	8-E/280	C.S. E	NO					- 4	105	× 3.	1		-		-	+
	CORNER	STONE VE	RIFIED BY	STUMPS	+ PITS,			_	Y 1	-	13.	/		+	+	1	H
	AT	6".							4		-	1		-	+	-	+
										-	(35)	01:					
	AFTER SCR	PAIZIMITUS	THIS PLAT,	TAPPEARS	THAT					-		01.					+
	THE LEGEN	DIS INCOR	RELT. THE	SOLIO CIL	CLE AT					-	1	3			+		-
	THIS POSITI	of REPRES	ENTS A MI	ARKER FOUR	10						1				+	+	

Subdivision Surveys

- Missouri Land Survey Program
 - (A note on this)
 - The Correct Plat
 - Prior Referenced Subd/Add.
 - Recorded Surveys
- Private Surveys



Geodetic Surveys Topographic Surveys

ALTA/NSPS Land Title Surveys

- Benchmarks
 - Missouri Land Survey Program
 - Horizontal & Vertical Control Maps
 - NGS National Geodetic Survey Data Explorer
 - Local Benchmark Database
 - · Such as St. Louis County
 - MODoT Plans
- FEMA Flood Data
 - FIRMettes
 - Georeferenced FIRM panel

- Title Commitment
 - Vesting Deed
 - Exception Documents
- P&Z Information
- Survey/Subdivision Records
- Right-of-way Route Plans
- Benchmarks
- Dig-Rite Locates
- FEMA Flood Data

Maps

- Google Earth
 - Free
- Global Mapper
 - Subscription
 - Handles most Spatial Data files
- Historic Topographic Maps
- ASCS Aerial Photos
 - Uncommon
- Google Street View
- Assessor's GIS

Professional Rapport

- Title Company(s)
- Assessor's Office(s)
- Recorder's Office(s)
- Fellow PLS's
- Local Attorneys
- City Engineering and Zoning
- Utility Locating Services

Survey Indexing

- · Ease of Retrieval
- Completeness of Indexing
 - · STR
 - Subdivision
 - Corner Index
 - Project

• FGS Index